

India Meteorological Department (Ministry of Earth Sciences)

National Bulletin No. 24 (BOB/06/2023)

TIME OF ISSUE: 2330 HOURS IST

DATED: 04.12.2023

FROM: INDIA METEOROLOGICAL DEPARTMENT (FAX NO. 24643965/24699216/24623220)

TO: CONTROL ROOM. NDM. MINISTRY OF HOME AFFAIRS (FAX.NO. 23093750) CONTROL ROOM NDMA (FAX.NO. 26701729) CABINET SECRETARIAT (FAX.NO.23012284, 23018638) PS TO HON'BLE MINISTER FOR S & T AND EARTH SCIENCES (FAX NO.23316745) SECRETARY, MOES (FAX NO. 24629777) H.Q. (INTEGRATED DEFENCE STAFF AND CDS) (FAX NO. 23005137/23005147) **DIRECTOR GENERAL, DOORDARSHAN (23385843)** DIRECTOR GENERAL, AIR (23421105, 23421219) PIB MOES (FAX NO. 23389042) UNI (FAX NO. 23355841) D.G. NATIONAL DISASTER RESPONSE FORCE (NDRF) (FAX NO. 26105912, 2436 3260) DIRECTOR, PUNCTUALITY, INDIAN RAILWAYS (FAX NO. 23388503) CHIEF SECRETARY, ODISHA (FAX NO. 0674-2536660) CHIEF SECRETARY, WEST BENGAL (FAX NO. 033-22144328) CHIEF SECRETARY, ANDHRA PRADESH (FAX NO. 0863-2441029, 08645-246600) CHIEF SECRETARY, TAMIL NADU (FAX NO 044-25672304) CHIEF SECRETARY, PUDUCHERRY (FAX NO 0413-2334145) ADMINISTRATOR, ANDAMAN & NICOBAR ISLANDS (FAX NO. 03192-232656)

Sub: Severe Cyclonic Storm "MICHAUNG" (pronounced as MIGJAUM) over Westcentral Bay of Bengal off south Andhra Pradesh and adjoining north Tamilnadu coasts (Cyclone Warning for Andhra Pradesh and adjoining North Tamil Nadu-Puducherry Coasts: Red Message)

The Severe Cyclonic Storm "MICHAUNG" (pronounced as MIGJAUM) over Westcentral & adjoining Southwest Bay of Bengal off south Andhra Pradesh and adjoining north Tamilnadu coasts moved north-northwestwards with a speed of 12 kmph during past 06 hours and lay centered at 2030 hours IST of 4th December, 2023 over Westcentral Bay of Bengal off south Andhra Pradesh and adjoining north Tamilnadu coasts near Latitude 14.3°N and Longitude 80.4°E, about 50 km southeast of Nellore, 130 km north of Chennai, 180 km south of Bapatla and 200 km southsouthwest of Machilipatnam.

It is likely to move nearly northwards parallel and close to south Andhra Pradesh coast and cross south Andhra Pradesh coast between Nellore and Machilipatnam, close to Bapatla during forenoon of 5th December as a **Severe Cyclonic Storm with a maximum sustained wind speed of 90-100 kmph gusting to 110 kmph**.

Track and Intensity Forecasts:

Date/Time (IST)	Position (Lat. ⁰N/ long. ⁰E)	Maximum sustained surface wind speed (Kmph)	Category of cyclonic disturbance
04.12.23/2030	14.3/80.4	95-105 kmph gusting to 115 kmph	Severe Cyclonic Storm
04.12.23/2330	14.6/80.3	95-105 kmph gusting to 115 kmph	Severe Cyclonic Storm
05.12.23/0530	15.2/80.3	90-100 kmph gusting to 110 kmph	Severe Cyclonic Storm
05.12.23/1130	15.8/80.4	90-100 kmph gusting to 110 kmph	Severe Cyclonic Storm
05.12.23/1730	16.3/80.6	60-70 kmph gusting to 80 kmph	Cyclonic Storm
06.12.23/0530	17.0/81.2	40-50 kmph gusting to 60 kmph	Depression
06.12.23/1730	17.7/82.0	20-30 kmph gusting to 40 kmph	Well Marked Low Pressure Area

Warnings:

(i) Rainfall Warning (graphics enclosed):

- North Coastal Tamil Nadu & Puducherry: Light to moderate rainfall at most places with heavy to very heavy rainfall at a few places is very likely on 4th and isolated heavy rainfall on 5th December and decrease thereafter.
- Coastal Andhra Pradesh: Light to moderate rainfall at most places and heavy to very heavy rainfall at a few places with extremely heavy falls at isolated places over coastal Andhra Pradesh & Yanam on 4th & 5th December. Exceptionally heavy rainfall at one or two places is also likely over south coastal Andhra Pradesh on 4th and over north coastal and adjoining south coastal Andhra Pradesh on 5th December. Isolated heavy rainfall is likely over north coastal Andhra Pradesh on 6th December.
- **Rayalaseema:** Light to moderate rainfall at many places with isolated heavy to extremely heavy falls is very likely on 4th and isolated heavy rainfall on 5th December and decrease thereafter.
- **Telangana:** Light to moderate rainfall at a few places with isolated heavy rainfall is likely on 4th. It is likely to increase becoming light to moderate rainfall at most places with isolated heavy to extremely heavy rainfall over the same region on 5th December.
- Odisha: Light to moderate rainfall at most places with isolated heavy rainfall is likely over south Coastal and adjoining south Interior Odisha during 4th & 6th with isolated heavy to very heavy rainfall over the same region on 5th December.

(ii) Wind warning:

• Southwest Bay of Bengal along & off north Tamil Nadu-Puducherry Coasts:

Squally wind speed reaching 50-60 kmph gusting to 70 kmph is prevailing along and off north Tamilnadu coast (Chennai and to its north). It would decrease gradually becoming 40-50 kmph gusting to 60 kmph by early morning of 5th and 30-40 kmph gusting to 50 kmph by forenoon of 5th December.

• Westcentral Bay of Bengal and along & off south Andhra Pradesh Coast:

Gale wind speed reaching **95-105 kmph gusting to 115 kmph** would prevail over westcentral Bay of Bengal around system centre 5 till early morning of 5th and gradually decreases thereafter becoming **90-100 kmph gusting to 110 kmph** from morning of 5th for subsequent 6 hours and further decrease thereafter.

Gale wind speed reaching 80-90 kmph gusting to 100 kmph is prevailing along and off Nellore district & 60-70 kmph gusting to 80 kmph along and off remaining districts of south Andhra Pradesh coast. It is likely to gradually increase becoming 90-100 kmph gusting to 105 kmph from 4th December midnight to 5th December forenoon and gradually decrease thereafter.

• Along & off north Andhra Pradesh Coast:

Squally wind speed reaching **50-60 kmph gusting to 65 kmph** is prevailing, it is likely to gradually increase **becoming 60-70 kmph gusting to 80 kmph** from 5th December morning for subsequent 24 hours. It would gradually decrease thereafter.

• Along & off Odisha Coast:

Squally wind speed reaching **35-45 kmph gusting to 55 kmph** is prevailing, it is likely to gradually increase becoming **40-50 kmph gusting to 60 kmph** from 5th December evening for subsequent 12 hours. It would gradually decrease thereafter.

(iii) Sea Condition:

• Southwest Bay of Bengal and along & off north Tamil Nadu-Puducherry Coasts:

High sea condition is prevailing and likely to continue during next 6 hours and likely to become high to very rough from 4th December night and very rough to rough thereafter till 5th December morning. It is likely to improve thereafter gradually.

• Westcentral Bay of Bengal and along & off south Andhra Pradesh Coast:

High to very high sea condition is prevailing over the region. It is likely to continue till 5th December noon. It is likely to improve thereafter gradually becoming high to very rough from 5th evening and very rough to rough from 6th morning for subsequent 12 hours.

Along & off North Andhra Pradesh Coast:

Rough to Very Rough to sea condition is likely on 4th December night, very rough to high on 5th and very rough to rough on 6th December.

• Along & off Odisha Coast:

Rough to Very Rough to sea condition is likely till 6th December morning.

(iv) Fishermen Warning (graphics attached):

Fishermen are advised not to venture into:

- Southwest Bay of Bengal and along & off North Tamil Nadu-Puducherry Coasts till 5th December.
- Westcentral Bay of Bengal and along & off Andhra Pradesh Coast till 6th December.
- Northwest Bay of Bengal and along & off Odisha coast till 6th December.

(v) Storm Surge (Graphics enclosed):

Storm surge of about 1-1.5 meter above astronomical tide likely to inundate south Coastal Andhra Pradesh districts at the time of landfall.

(vi) Damage Expected over coastal districts of South Andhra Pradesh (Nellore, Tirupati Prakasam, Bapatla, Guntur, Krishna and West Godavari) and adjoining coastal districts of North Tamil Nadu-Puducherry:

- Major damage to thatched houses/ huts. Roof tops may blow off. Unattached metal sheets may fly.
- Possibilities of damage to vulnerable structure.
- Breaking of tree branches, uprooting of large avenue trees. Major damage to banana and papaya trees. Large dead limbs blown from trees.
- Minor damage to power and communication lines due to breaking of branches and uprooting of trees.
- Major damage to Kutcha and minor damage to Pucca roads due to heavy rain.
- Damage to paddy crops, horticultural crops and orchards.
- Sea water inundation in low lying areas after erosion of Kutcha embankments
- Inundation of low lying areas in coastal districts due to heavy rainfall and flash flood
- Localized Flooding of roads and closure of underpasses mainly in urban areas of the above region.
- Occasional reduction in visibility due to heavy rainfall.
- Disruption of traffic due to water logging and squally winds
- Localized Landslides/Mudslides
- It may lead to riverine flooding in some river catchments (for riverine flooding please visit Web page of CWC)


(vi) Action Suggested for coastal districts of South Andhra Pradesh and adjoining coastal districts of North Tamil Nadu-Puducherry:

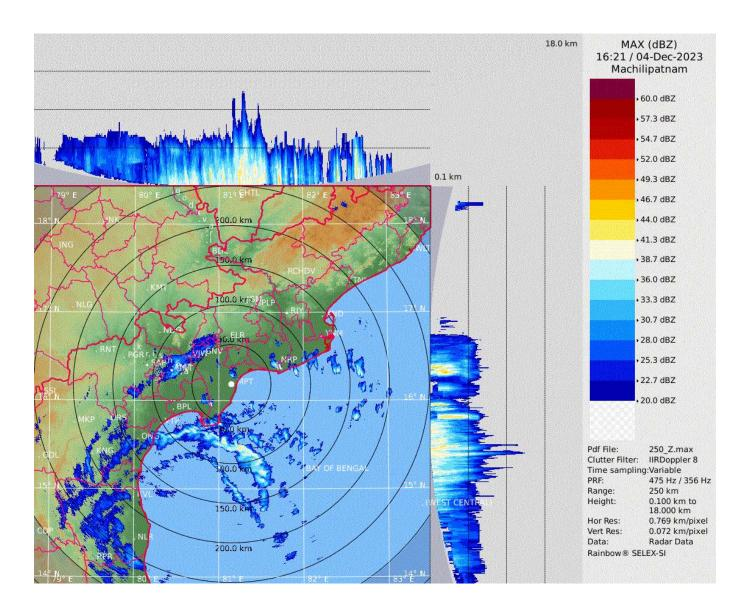
- Total suspension of fishing operations.
- Surface transport and shipping operations need to be regulated
- Onshore & Offshore operation need to be regulated as per guidelines
- Coastal hutment dwellers to be in safer places.
- People in affected areas to remain indoors.
- Avoid going to areas that face the water logging problems often.
- Avoid staying in vulnerable structure.

The system is under continuous surveillance and the next message will be issued at 2330 hours IST of 04th December, 2023.

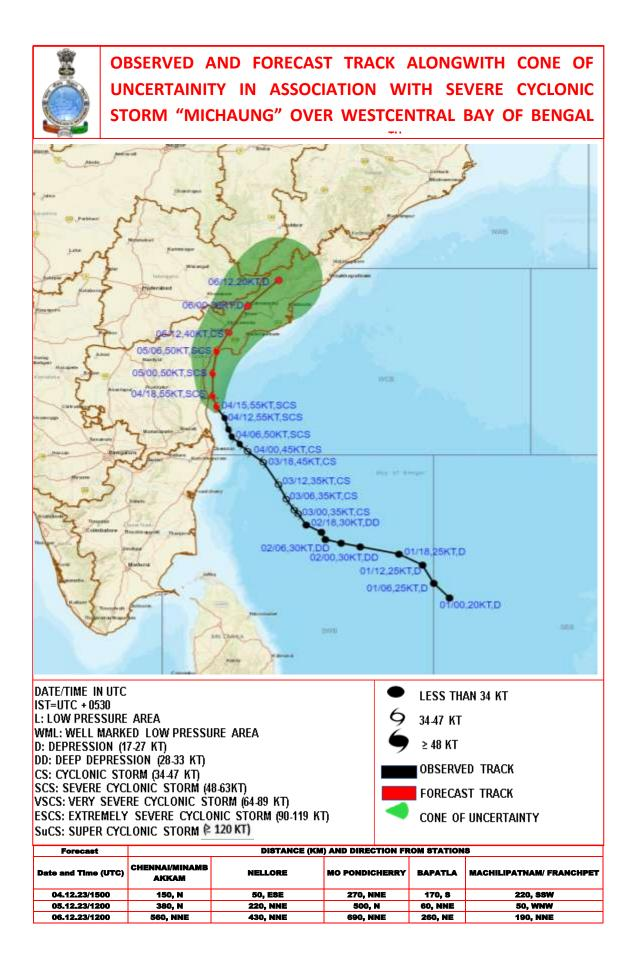
(S.P. SINGH) Scientist C, Cyclone Warning Division, New Delhi

Copy to: ACWC Chennai/ ACWC Kolkata/ CWC Bhubaneswar/ CWC Vishakhapatnam/ MC Amravati

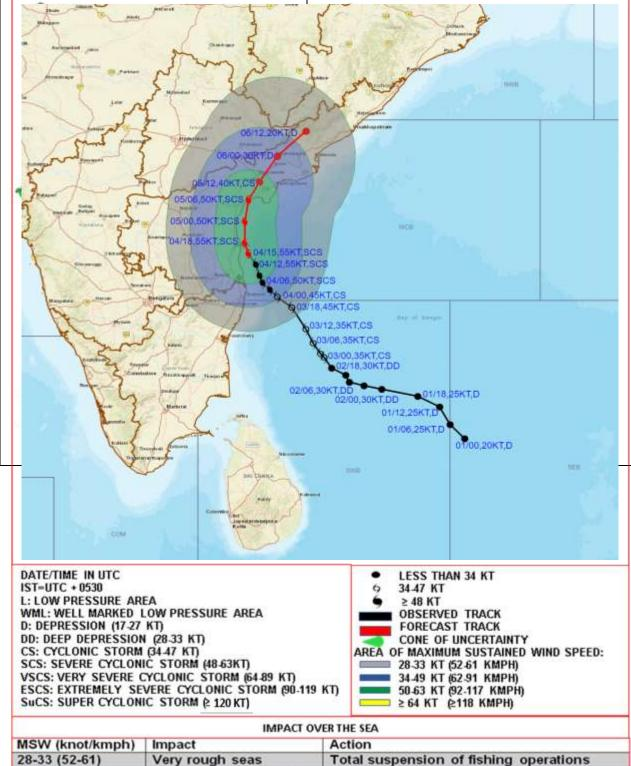




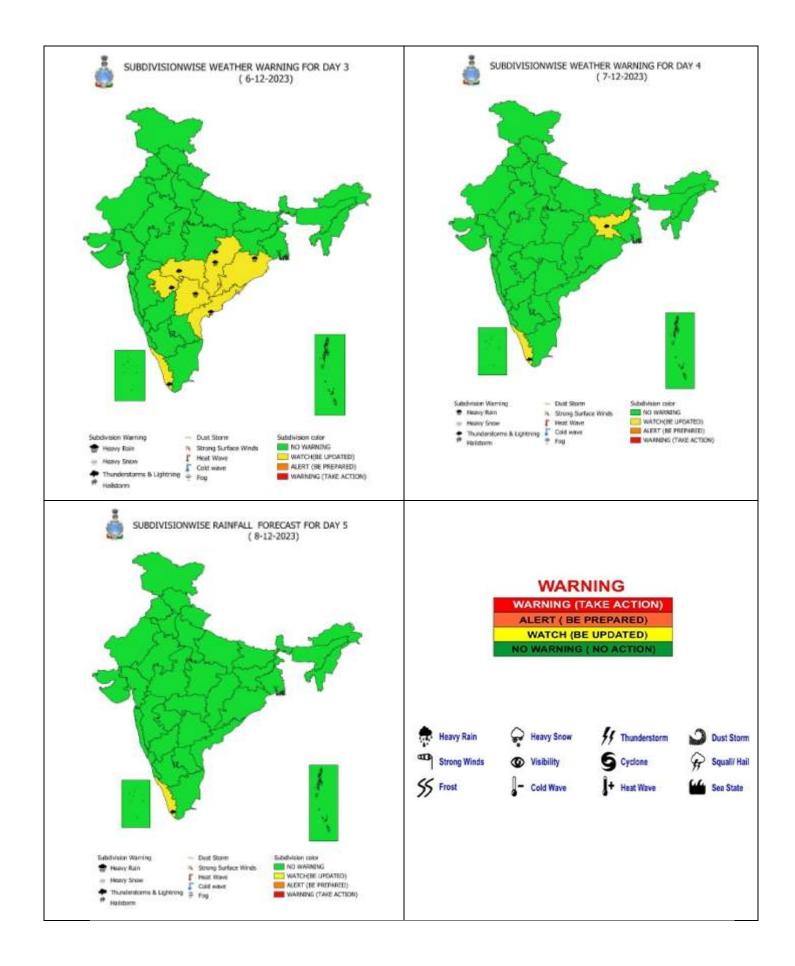
Machilipatnam DWR

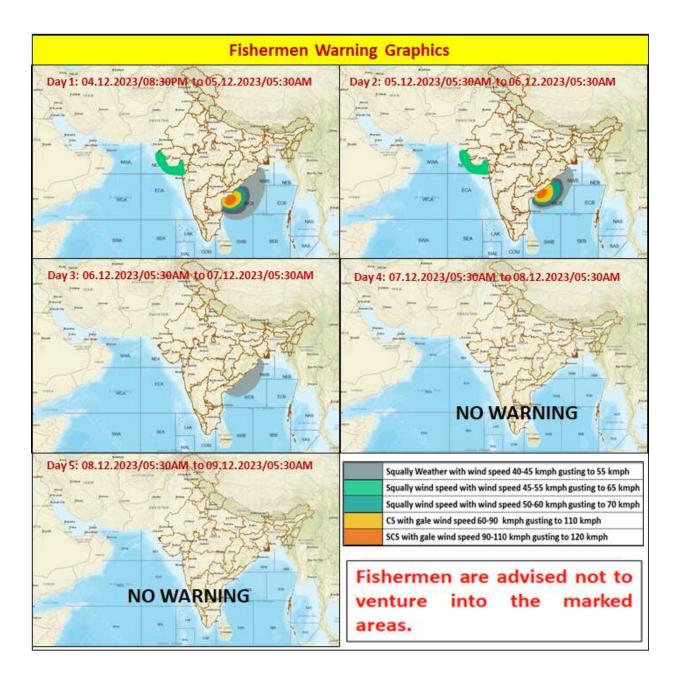


OBSERVED AND FORECAST TRACK ALONGWITH QUADRANT WIND IN ASSOCIATION WITH SEVERE CYCLONIC STORM "MICHAUNG" OVER WESTCENTRAL BAY OF BENGAL BASED ON 1500 UTC (2030



28-33 (52-61)	Very rough seas	Total suspension of fishing operations
34-49 (62-91)	High to very high seas	Total suspension of fishing operations
50-63 (92-117)	Very high seas	Total suspension of fishing operations
≥ 64 (≥118)	Phenomenal	Total suspension of fishing operations





Storm Surge Warning Graphics based on Forecast Track

STORM SURGE HEIGHT INFORMATION:

* The below listed surge heights are over and above astronomical tide.

MANDAL/TALUK	DISTRICT	STATE / UNION TERRITORY	NEAREST PLACE OF HABITATION	STORM SURGE (m)	EXPECTED INUNDATION EXTENT (km)
Repalle	Guntur	Andhra Pradesh	Repalle	0.4-1.1	Upto 0.25
Bapatla	Guntur	Andhra Pradesh	Bapatla	0.4-0.8	Upto 0.19
Avanigadda	Krishna	Andhra Pradesh	Ramakrishnapuram	0.3-0.8	Upto 0.25
Chirala	Prakasam	Andhra Pradesh	Kotha Peta (Rural)	0.4-0.6	Upto 0.12
Machilipatnam	Krishna	Andhra Pradesh	Perupalem	0.2-0.5	Upto 0.16
Ongole	Prakasam	Andhra Pradesh	Kanuparthi	0.2-0.6	Upto 0.15
Sullurpeta	Nellore	Andhra Pradesh	Duggaraja Patnam	0.2-0.7	Upto 0.18

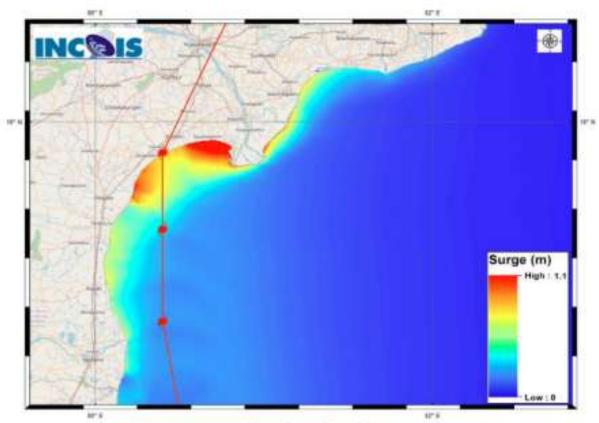


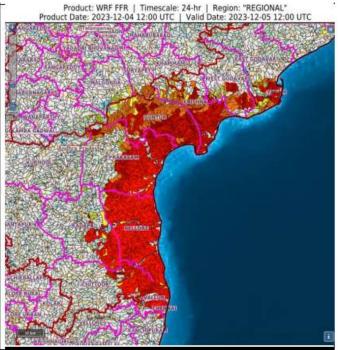
Figure Storm Surge Map

Flash Flood Guidance

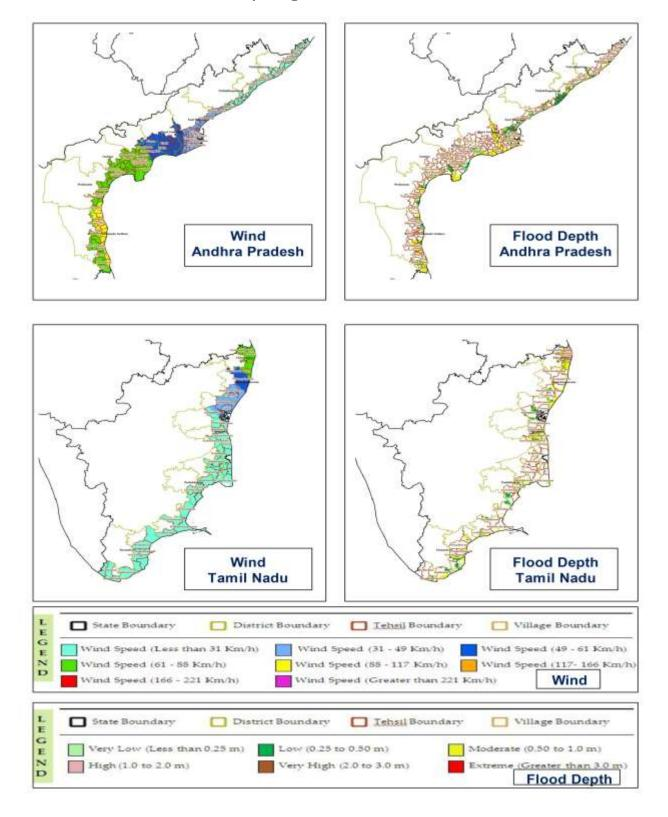
24 hours Outlook for the Flash Flood

Risk (FFR) till 1730 IST of 05-12-2023 : High flash flood risk likely over few watersheds & neighbourhoods of East Godavari, Guntur, Krishna, Prakasam, Nellore, Vishakhapatnam, West Godavari, Chittoor, Kurnool and Kadapa districts of Andhra Pradesh; Yanam district of Puducherry, Wanaparthy, Khammam, Nagarkurnool, Nalgonda and Suryapet districts of Telangana; Chennai, Kanchipuram and Tiruvallur districts of Tamil Nadu.

Surface runoff/ Inundation may occur at some fully saturated soils & low-lying areas over AoC as shown in map due to expected rainfall occurrence in next 24 hours.



Hazard Map with Severe Cyclonic Storm MICHAUNG over Westcentral & adjoining off south Andhra Pradesh and adjoining north Tamilnadu coasts



Realized Rainfall (mm) during past 06 hours from 0830-1730 hours IST of today (04.12.2023):

TAMILNADU, PUDUCHERRY & KARAIKAL: Sholinganallur – 232; Icehouse – 234; Greater Chennai Corporation (GCC) – 215; Royapuram – 163; Kodambakkam – 199; Tondaiyarpet-156; Valasaravakkam – 163; National Institute Ocean of Technology (NIOT) – 152; Taramani – 171; Nungambakkam – 173; Kattapakkam – 184; Puzhal – 142; Alandur – 130;_Meenambakkam – 156; Manali – 107; YMCA Nandanam – 139; Tirur – 134; Anna University – 151; Teynampet - 96

***COASTAL ANDHRA PRADESH**:* Nellore - 68.6; Kavali - 53.6; Narsapur - 39.1; Ongole – 26; Machilipatnam - 25.2; Kakinada - 23.8; Bapatla - 14.4; Nellore-92.5; Podalakur-38; Narsapur – 34; Kakinada–21; Venkataramannagudem-20.5; Gangavaram_Port – 20; Repalle – 17; Chinna_Ganjam – 14; Kalavacharla - 11.5; Gopannapalem- 10.5; Yellamanchilli- 8.5